NINE MILE CANYON GROWS UP

IT'S NOT THE CANYON YOU ONCE NEW

 Rock art will only be preserved and respected when it becomes an economic driver



NINE MILE BECAME VALUABLE TO CARBON COUNTY WHEN PEOPLE FROM AROUND THE WORLD SHOWED UP TO SEE IT

Vandalism reduction only comes as the public begins to understand rock art. It's hard for us to respect things we don't understand, so education is the key.





HERE IS WHAT CARBON COUNTY HAS DONE:

- I Paved the road to protect the sites from damaging dust
- 2- Put site location signs at 10 rock art sites
 - Here is how that came about
- 3- Created a GPS-triggered app for tablets and cell phones
- 4- URARA site etiquette signs are now displayed in many locations
- Price City includes URARA site etiquette information on its website
- BLM is once again working to place interpretive signs

WHAT ATTRACTS VISITORS TO NINE MILE?







THANK YOU, URARA, FOR HELPING WITH SIGN EXPENSES



CARBON COUNTY GETS IT

Recently a large boulder fell from a high cliff and ended up on the road. A county road
crew arrived to move it and discovered it had petroglyphs on it. They contacted a county
commissioner who had them move the boulder to the side of the road with the
petroglyph facing the road.



THE FIRST PROMISE TO DO SOMETHING IN THE CANYON CAME IN 1996

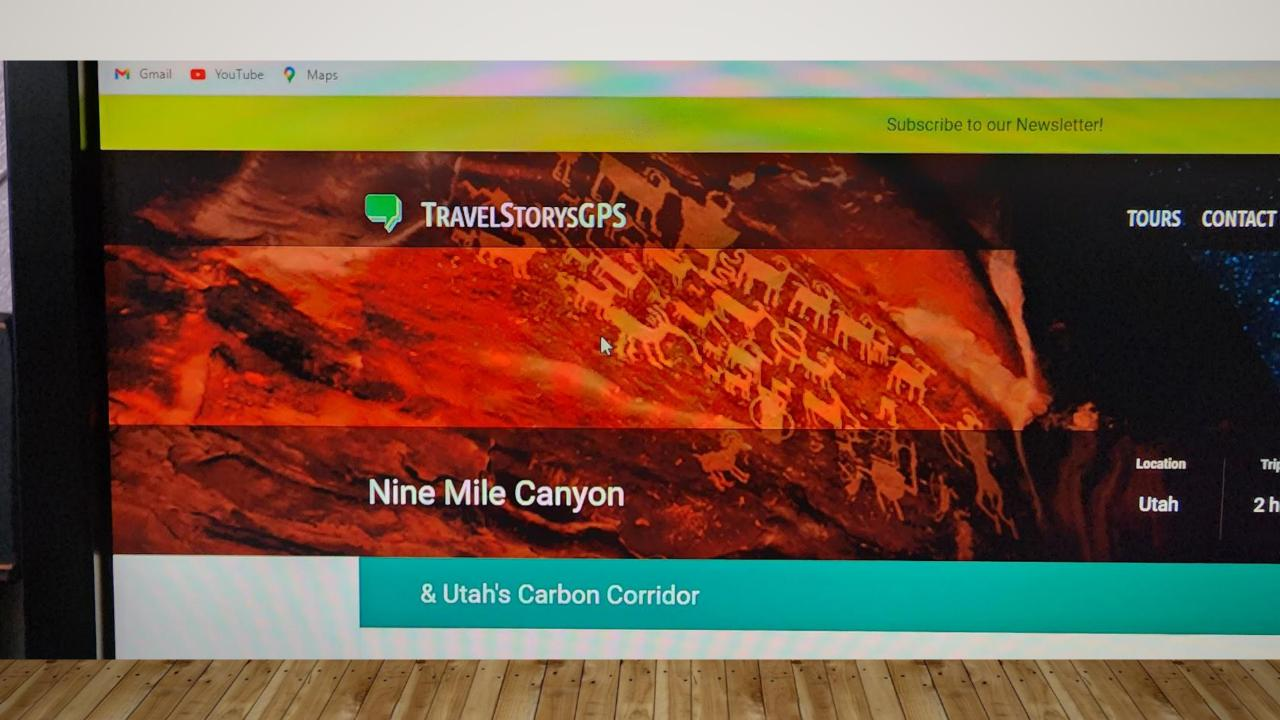
There have been several other fits and starts to establish an interpretive plan with interpretive signs but the only signs in the canyon are site location signs erected by Carbon County and rock art etiquette signs partially paid by URARA and erected by Carbon County.







THESE ARE SITE LOCATION SIGNS, NOT INTERPRETIVE SIGNS.WE NEED INTERPRETIVE SIGNS.




TRAVEL STORYS IS GPS TRIGGERED SO PHONE DATA IS NOT NEEDED

AS YOU APPROACH A SITE THE GPS PINGS YOUR PHONE AND THEN RECITES WHAT YOU ARE GOING TO SEE

I WROTE THE TEXT FOR THE NINE MILE SECTION

USING IT IS JUST LIKE GOING ON ONE OF MY TOURS



ROCK ART CONSERVATION WILL ONLY HAPPEN WHEN IT BECOMES AN ECONOMIC DRIVER

Carbon County says Nine Mile Canyon is the number one requested location for information and hotel surveys of visitor visits to the area verifies that

It is because people are visiting Nine Mile by increasingly high numbers that the County has been willing to invest money in the canyon and they are seeing increasing visits and increasing TRTs (transient room taxes)

Our responsibilities then are to help control the crowds so the rock art doesn't suffer.

I have conducted tours in the canyon for about 25 years and this year I am seeing more guests. Right now I am doing 5 tours in 9 days. Monday and Tuesday this week I spent with a family from Idaho in the San Rafael Swell, last year we went to Nine Mile. That gives me one-on-one time for education.

URARA- SUPPORT ROCK ART PROTECTION BY HELPING FUND EDUCATION, ESPECIALLY CITY AND COUNTY ELECTED OFFICIALS

THANK TO STEVE AND DIANEA ACERSON FOR YOUR EFFORTS.

THEY VISITED WITH THE COUNTY AND PRICE CITY ELECTED OFFICIALS AND THAT PAVED THE WAY FOR THE LOCAL SUCCESSES. VISIT THE PRICE CITY WEB PAGE TO SEE THE URARA SITE ETIQUETTE POLICY DISPLAYED.